

ISLAND CRUISES

Thorsborne Trail Transfers
 Tours and Transfers from both Cardwell and Lucinda
 Zoe Bay Tour
 Channel Tours
 Private Charless

BOOKINGS: 0499 335 383

 Driving to Cairns from Innisfail on Bruce Hway, turn left at Palmerston Hway turnoff (4 km). Drive approx. 30 kms to Wooroonooran NP. Vantage points, Crawford's Lookout & Mamu Tropical Skywalk, give spectacular views of the Johnstone River Gorge. There are many picnic and swin Henrietta & Goolagan's Creek & self-guided walks. Go back towards Innisfail, take South Johnstone turnoff on right and take a scenic drive along Henderson Drive to Wangan then Paronella Park. • Driving north to Cairns turn off & drive 8 km to Josephine Falls carpark. This is the starting point for Broken Nose & the Summit treks (see Walking Track maps over). 10 min. walk through beautiful rainforest to Falls. Returning, turn right. Take picnic lunch to have beside deep waterhole of The Golden Hole Recreational Area.

Babinda Bramston Boulders Beach Ella Bay INNISFAIL

• On your way to or from Cairns, take turnoff at Babinda to the Boulders (see maps over). • Coconut-fringed Bramston Beach is just 13 km from the highway (turnoff before Miriwinni). Have lunch or swim. Returning (6 km), take turnoff to **Eubenangee Swamp N.P.** • Follow walking track to Lookout (remember insect repellent). After walk, continue south past historic Garradunga Hotel. Follow Old Bruce Hwy and signs around to left to Flying Fish Point/Innisfail (alternate route). Continue to the **Coconuts** - turn right to view the picturesqe mouth of the river). Continue to panoramic Lookout, have a relaxing meal at Flying Fish Point Cafe, Campers and fishermer continue to the Flying Fish Point Tourist Park and secluded Ella Bay N.P.



#### COQUETTE PT - AUST SUGAR HERITAGE CENTR **ETTY BAY - MOURILYAN HARBOUR**

From Innisfail, drive south on Bruce H'way (1 km) and turn right to Townsville. Continue until Mourilyan (8 km). Stop at the **Heritage Centre** and experience the drama and heritage of the Sugar industry.

- Take next left turn to charming Etty Bay, follow sign left (13 km). Look out for cassowaries as you drive over the top of the range but don't miss the breathtaking ocean view. Swim & enjoy lunch.
- Driving back, take turn on left & go to Mourilyan Sugar Terminal (7 km) and Mourilyan Harbour
- and boatramp. Don't forget insect repellent when fishing & crabbing.
- Visit the coral beaches of **Barnard Islands** (N.P. permits required) or **Olive** Rock for great fishing.
   Returning, turn right off highway at sign to East Innisfail. Continue to roundabout at the new

Jubilee Bridge, turn right along the Corso out to Coquette Point for fantastic spectacular views. Watch for cassowaries. Return to Innisfail.

**ATTRACTIONS** 

mamu tropical



# PARONELLA PARK - CANECUTTER WAY

From Innisfail, drive south on Bruce H'way (1 km) and at Townsville turn off, drive straight ahead along the Canecutter Way (Old Bruce H'way).

Drive and enjoy the wonderful scenery, country pubs and towns - to Wangan,

South Johnstone (8 km), Mena Creek Hotel and Paronella Park (17 km), a must see destination needing to be seen to be believed (allow 2 hrs). Historic buildings, guided tours, rainforest walks, tropical gardens & picnic area.

• Drive on to Silkwood, home of Australia's smallest National Bank, and on to Kurrimine Beach, a quiet village renowned for fishing and boating. King Reef is just 100 metres off shore and you can even walk to the reef at low, low tide.

· Returning to Innisfail via Bruce Hway, turn right to Cowley Beach- where there is access to a boat ramp, View or visit the uninhabited Barnard Islands, (National Park permits required). Take a picnic lunch and walk south along the beach to the mouth of iverpool Ck for a spot of fishing.



Published by Graphically Speaking, M: 0408 184 805, Fmail: infn@gspeak.com.au, Website: www.gspeak.com.au

Flying Fish Point

INNISFAIL

9 Flizabeth St Flying Fish Point

(7km to Innisfail)

· Breakfast, Lunch and

Dinner - 7 days a week

· Fresh Seafood prepared

Daily on the premises

· Dine-in or Takeaway

4061 2180

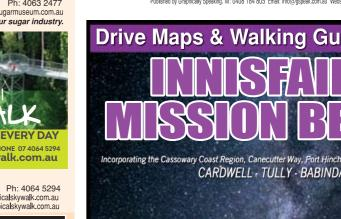
OPEN 0730 to 2000

Try our Famous

Fish and Chips

· Licensed Café

on the beach



Powered by Hydro Electricity







### GREAT FOOD AND DRINKS EVERY DAY Corner of Japoonvale Rd & Mena Creek Rd Mena Creek, Ph (07) 4065 320 Mena Creek Hotel Japoonvale Rd, Mena Creek Ph: 4065 3201 Accommodation, great meals Fax: 4065 3261 www.menacreekhotel.com.au\_info@i Kurrimine Beach Motel Hawthorne Dr, Kurrimine Bch For that perfect holiday or romantic hideaway. nebeachmotel.com.au kbmotel@bigpond.com **QCWA Kurrimine Beach Holiday Units** Fax: 4065 6309 Bookings Ph: 4065 6391 King Reef Resort Hotel acobs Rd, Kurrimine Bch Ph: 4065 6144 WINERY Murdering Point Winery 161 Murdering Pt Rd, Silkwood East Ph: 4065 2327 ngpointwinery.com.au Fax: 4065 2247 PEN 7 DAYS Murdering Point Rd ilkwood East 4857 one (07) 4065 2327 **RADIO STATIONS** KOOL FM 98.3 (See AD over)

7 4★ ACCOMMODATION

2 Pacific Pde, Mission Bch •

Castaways Resort & Spa (See MAP over)

mena


creel

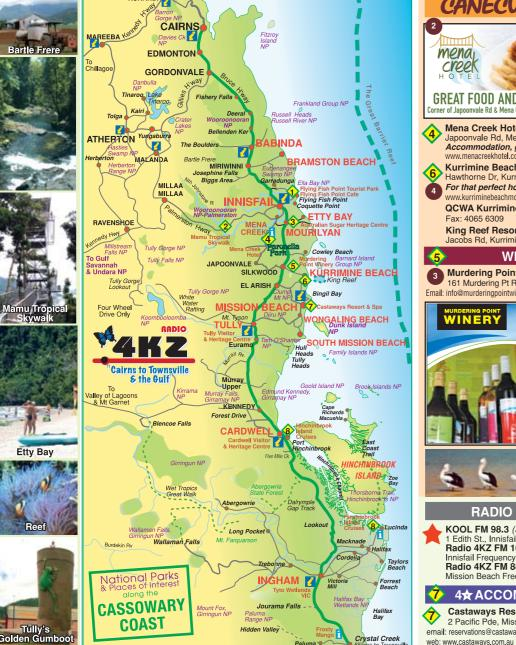


#### Escape to **MISSION BEACH**











#### HOTEL / MOTEL / UNITS

Kurrimine Beach Motel Hawthorne Dr, Kurrimine Bch Email: kbmotel@bigpond.com Fax: 4065 6344 Web: www kurrimineheachmotel com au

Quiet retreat for family, honeymoon, corporate, backpacke

QCWA Kurrimine Beach Holiday Units
Cnr Esplanade & Bramble Sts, Kurrimine Bch Fax: 4065 6309 Bookings Ph: 4065 6391

#### **HOLIDAY VILLAGE/VAN PARK**

King Reef Resort Hotel Jacobs Rd, Kurrimine Bch Ph: 4065 6144 Fax: 4065 6172 nail: info@kingreef.com.au AAA rated: \*\*\*\*Cabins, \*\*\*+Caravan Park

# Escape to ISSION BEACH

Mission Beach's coastline comprises 24 km of golden, sandy beaches & cool green rainforest with many islands dotting the norizon and many bush walks within the national parks, state forests or World Heritage areas. It includes Garner's. Brooke's. Narragon, Bingil Bay, Wongaling and South Mission Beaches



#### **HOLIDAY VILLAGE/VAN PARK**

Mission Beach Hideaway Holiday Village Porter Prom, Mission Bch Ph: 4068 7104 

#### RESORT

Castaways Resort & Spa (See AD over) Castaways Resort & Spa (See AD over)
2 Pacific Pde, Mission Bch Ph: 4068 7444 email: reservations@castaways.com.au • Toll Free: 1800 079 002

#### **1** CALM WATER TOURS

Snapping Tours

Commercial Wharf, Innisfail Ph: 0448 814 655 email: snappingtours@gmail.com www.snappingtours.com.au Glass bottom boat, also Mourilyan Harbour & Russell River



#### HOTEL/MOTEL/UNITS

Barrier Reef Motel 2 River Ave, Bruce Hwy, Innisfail ail: stay@barrierreefmotel.com.au www.barrierreefmotel.com.au

#### 41 mod A/C Units. Restaurant & Bar. Wifi avail. RACQ ★★★☆ HOLIDAY VILLAGE/VAN PARK

August Moon Caravan Park

Bruce Hwy, 4 mins south of Innisfail • Ph: 4063 2211 stay@augustmoon.com.au; www.augustmoon.com.au Fax: 4063 2294 Quiet, friendly, shaded, Ensuite cabins, Pool & BBQ ★★★☆ Big 4 Innisfail Mango Tree Tourist Park

Adj. Bruce Hway • 6 Couche St, Innisfail • Ph: 4061 1656 email: info@mangotreepark.com.au Shady drive thru sites, Campers Kitchen, free BBO, Pool & E/s cabins

on banks of Sth Johnstone B. BACO ★★★☆ BIG 4 & O PARK

2 Flying Fish Point Tourist Park

(See AD at top of page) 39 Elizabeth St, Flying Fish Pt, I'fail Ph: 4061 3131 email: info@ffpvanpark.com.au

RiverDrive Van Park

7 River Ave, Bruce Hwy (Sth), Innisfail • Ph: 4061 2515 Shady walk to town, FREE BBQs, Right on River,★★★







Ph 4061 2180

07 4063 2211

Mission Beach

Hideaway

INNISFAIL

**FREE** Tour bookings at Reception Lounge

ourtesy Tour Transfers • Pick up from Bus Termina

Tourists Only - No Permants • Playground & Rec Room

Rain Forest Setting Opposite a Golden Beach

• Villa En Suite Cabins • Tent Sites • Fishing Jetty/Ramp

Flying

AUGUST MOON

**BIG4 Innisfail** 

6 Couche St, Innisfail, Q, 4860

mangotreepark.com.au

**Mango Tree Tourist Park** 

The perfect base to explore was

**Great Value Cabins** 

## ROTHNIE'S **PHARMACY** George Kotzas, Ph.C., M.P.S. YOUR FAMILY CHEMIST

PROMPT PRESCRIPTION SERVICE Nina Ricci

 Sally Hansen
 Coral Colours Tabac • Pierre Cardin 60 EDITH ST, I'FAIL A/h: 4061 2038 Tel: 4061 1163

Rothnie's Pharmacy

Ph: 4061 1163 60 Edith St, Innisfail email: rothniesinnisfail@bigpond.com

# **INNISFAIL EATERIES**

1 Flying Fish Point Cafe 9 Elizabeth St, Flying Fish Pt Ph: 4061 2180 Beachfront Café • 7 Days • 0730 to 2000 hours.



Innisfail RSL

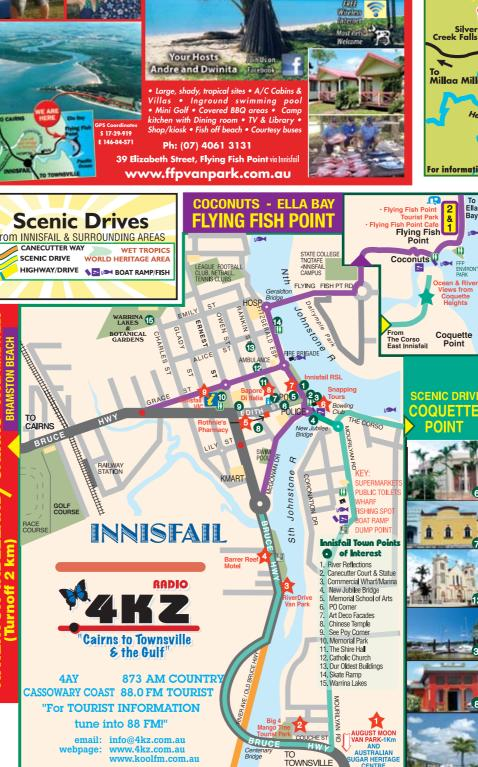
18 Fitzgerald Esplanade, Innisfail Ph: 4061 1601 web: www.innisfailrsl.com.au



#### Sapore Di Italia

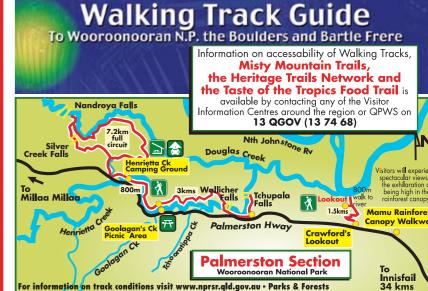
54 Rankin St. Innisfail Ph: 4061 2326 Authentic Italian cuisine, coffee, sweets 7 Days, BYO







Where Rivers and Nations Meet



Tropics World Heritage Area, Wooroonooran boasts some of the oldest surviving rainforest in the world.

Walking tracks include:

•Crawford's Lookout to North Johnstone River Lookout (1.5kms) - the track winds down, dropping some 500m. There is access to river via a steep 800m walk from junction

·Crawford's Lookout along Highway to the entrance to Tchupala Falls (2kms).

For information on

•From here the track leads either to Tchupala Falls or to spectacular Wallicher Falls

•Continue to Goolagan's Ck Picnic Area (3kms)

34 kms From Goolagan's Creek Picnic Area a short track (800m) then follows Henrietta Creek and links the picnic and camping areas. From here, the track climbs the ridge that separates Henrietta and Douglas Creeks. It then winds slowly down towards Nandroya Falls (2kms) from the camping area. Return back along the main Nandroya Falls track or continue along the full circuit track (7.2km). It then skirts a steep hillside before rejoining the main track about 1km from the camping area Camping permits can be obtained from the self-registration station at the camping area.

FOR YOUR SAFFTY Babinda Creek has The 'Boulders' claimed many lives KEEP TO WALKING TRACKS. Only 8 kilometre from the Babinda turnoff beneath the P foothills of Bartle Frere, lie the beautiful Boulder which is the starting point for several xcellent bushwalks

> the Boulders Lookout (100m); Devil's Pool Lookou (470m) and onto Boulders Gorge Lookout (600m)

These include:

Devil's Pool Walk to

track conditions visit www.nprsr.qld.gov.au Bartle Frere Summit Gourka Gourka Trail Wooroonooran National Park FOR FIT & EXPERIENCED WALKERS ONLY If planning a trip contact Ph: 13 QGOV (13 74 68)

For up to date information visit www.nprsr.qld.gov.au - Parks & Forests At 1622 metres, Bartle Frere is Queensland's The trail to Broken Nose is 10km return (allow 8hrs), is difficult and steep. There is no water highest peak. Distance to the Summit is 7.5

kilometres (allow 2 days return). The trail is unformed and very steep in some places. Keep to marked trail as it is easy to get lost in dense rainforest. Access to the trail is at the turnoff to losephine Falls (2 kilometres south of Miriwinni) on the Bruce Highway. The park entrance is 8 kilometres from the turnoff. From the parking area you will make a steep gradual climb coming to Big Rock Camp. You seek local info from Ranger Station; can either climb to Broken Nose or continue to pass over numerous granite boulders, and on to the Summit. From the Summit, you can return to your starting point or continue on to the Junction camp (15 kilometres total length). Be sure to make private transport arrangements. - take a fuel stove, no fires permitted.

along the trail. Offers excellent views of the coast and the Atherton Tableland. A camping permit is required & available from a self-registration stand at Josephine Falls trail end.

Only the fittest bushwalkers can cover this distance in one day so the hike is best undertaken over 2 days. SAFETÝ FOR HIKERS

- have correct maps and compass;

- have adequate food, water, clothing suitable for wet & cold conditions; - give details of proposed trip to a responsible

