



 Bruce Highway, Cardwell • Ph: 4066 8601 email: info@greatgreenwaytourism.com Fax: 4066 8116
 Tully Visitor Information Centre Bruce Hwy, Tully Ph: 4068 2288 email: tullytourism@ccrc.qld.gov.au Fax: 4068 2858 web: www.cassowarycoasttourism.com.au

#### **CARAVAN PARK**

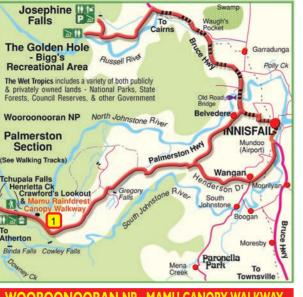
August Moon Caravan Park Bruce Hwy, 4 mins south of Innisfail • Ph: 4063 2211 stay@augustmoon.com.au/www.augustmoon.com.au Fax: 4063 2294 Quiet, triendly, shaded ensuite cabins. pool. BBQ

#### **BEACHSIDE CAFE**

 Flying Fish Point Cafe

 9 Elizabeth St, Flying Fish Pt
 Ph: 4061 2180





### WOOROONOORAN NP - MAMU CANOPY WALKWAY - IOSEPHINE FALLS - THE GOLDEN HOLE

Driving to Cairns from Innisfail on Bruce H'way, turn left at Palmerston H'way turnoff (4 km). Drive approx.
 30 kms to Wooroonooran NP. Vantage points, Crawford's Lookout & Mamu Rainforest Canopy Walkway,
 give spectacular views of the Johnstone River Gorge. There are many picnic and swimming spots such as
 Henrietta & Goolagan's Creek & self-guided walks. Go back towards Innisfail, take South Johnstone turnoff
 on right and take a scenic drive along Henderson Drive to Wangan then Paronella Park.
 Driving north to Cairms turn off & drive 8 km to Josephine Falls carpark. This is the starting point for Broken
 Nose & the Summit treks (see Walking Track maps over). Take picnic lunch, 10 min. walk through beautiful
 rainforest to Falls.



### BABINDA BOULDERS - BRAMSTON BEACH UBENANGEE SWAMP - FLYING FISH POIN

•On your way to or from Cairns, take turnoff at **Babinda** to the **Boulders** (see maps over), hire a kayak. •Coconut-fringed **Bramston Beach** is just 13 km from the highway (turnoff before Miriwinni). Have lunch or swim. Returning (6 km), take turnoff to **Eubenangee Swamp N.P**. •Follow walking track to Lookout (remember insect repellent). After walk, continue south past historic **Garradunga Hotel**. Follow Old Bruce Hwy and signs around to left to Flying Fish Point/Innisfail (alternate route). Continue to the **Coconuts** - turninght to view the picturesque mouth of the river). Continue to panoramic **Lookout**, then have a relaxing meal at beachside **Flying Fish Point Cafe.** Campers continue to the van park and secluded **Ella Bay N.P**.



# COQUETTE POINT - AUSTRALIAN SUGAR MUSEUM - ETTY BAY - MOURILYAN HARBOUR

From Innisfail, drive south on Bruce H'way(1 km) and turn right to Townsville. Continue until **Mourilyan** (8 km). Stop at the **Heritage Centre** and experience the drama and heritage of the Sugar industry. • Take next left turn to charming **Etty Bay**, follow sign left (13 km). Look out for **cassowaries** as you drive over the top of the range but don't miss the breathtaking ocean view. Swim & enjoy lunch. • Driving back, take turn on left & go to Mourilyan Sugar Terminal (7 km) and **Mourilyan Harbour and boat ramp.** Don't forget insect repellent when **fishing & crabbing**. • Visit the coral beaches of **Barnard Islands**(N.P. permits required) or Olive Rock for great fishing.

Visit the collar bearbard is so barnard is shallow (vir.) permitts required/of bive hock for great issuing
 Returning, turn right off highway at sign to East Innisfail. Continue to roundabout at the new
 Jubilee Bridge, turn right along the Corso out to **Coquette Pt** for fantastic
 views. Watch for cassowaries. Return to Innisfail via Jubilee Bridge.

ATTRACTIONS

Australian Sugar Heritage Centre

Mamu Rainforest Canopy Walkway

Ph: 4063 2477

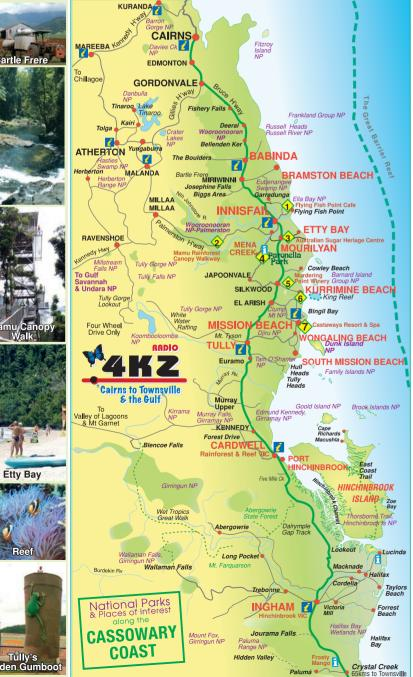
OPEN 7 Days

mamu

one: 4064 5294

AINFOREST CANOPY WALKWAY

Bruce Hwy, Mourilyan



nentic Country Pub MENA CREEK HOTEL 1:07 4065 320 Mena Creek Hotel lapoonvale Rd, Mena Creek Ph: 4065 3201 Accommodation, great meals Fax: 4065 3261 Just 50m from Paronella Park Kurrimine Beach Motel Ph: 4065 6311 awthorne Dr, Kurrimine Bch QCWA Kurrimine Beach Holiday Units Fax: 4065 6309 Bookings Ph: 4065 6391 King Reef Resort Hotel Ph: 4065 6144 Jacobs Rd, Kurrimine Bch WINERY Murdering Point Winery 3 161 Murdering Pt Rd, Silkwood East Ph: 4065 2327 Email: info@murderingpointwinery.com.au Eax: 4065.2247 h Queensla N 7 DAYS - 5.00pm 61 Murdering Point Rd ood Fast 4857 one (07) 4065 2327 **RADIO STATIONS** KOOL FM 98.3 (See AD over)

CANECUTTER WAY

1 Edith St., Innisfail •	Ph: (07) 4061 7983
Radio 4KZ FM 102.5	
Innisfail Frequency •	Ph: (07) 4061 6677
Radio 4KZ FM 88.5	
Mission Beach Frequency •	Ph: (07) 4061 6677
Radio 4KZ 531	
1 Edith St., Innisfail •	Ph: (07) 4061 6677

# 4☆ ACCOMMODATION

Castaways Resort & Spa (See MAP over) 2 Pacific Pde, Mission Bch Ph: 4068 7444 email: reservations@castaways.com.au • Toll Free: 1800 079 002 web: www.castaways.com.au



## PARONELLA PARK - CANECUTTER WAY -II KWOOD - KURRIMINE BEACH - COWLEY BCK

From Innisfail, drive south on Bruce H'way (1 km) and at Townsville turn off, drive straight ahead along the **Canecutter Way** (Old Bruce H'way). • Drive and enjoy the wonderful scenery, country pubs and towns - to **Wangan**,


South Johnstone (8 km), Mena Creek and Paronella Park (17 km), a mussee destination needing to be seen to be believed (allow 2 hrs). Historic buildings, guided tours, rainforest walks, tropical gardens & picnic area.

 Drive on to Silkwood, home of Australia's smallest National Bank, and on to Kurrimine Beach, a quiet village renowned for fishing and boating. King Reef is just 100 metres off shore and you can even walk to the reef at low, low tide.
 Returning to Innisfail via Bruce Hway, turn right to Cowley Beach- where there is access to a boat ramp. View or visit the uninhabited Barnard Islands. (National Park permits required). Take a picnic lunch and walk south along the beach to the mouth of Liverpool Ck for a spot of fishing.










Published by Graphically Speaking, 21 Moriarty St, Innisfail Q 4860. Ph: (07) 4061 6105 Fax: (07) 4061 1786 Website: www.gspeak.com.au



Powered by Hydro Electricity www.paronellapark.com.au

