

Ph: 4068 2288

Fax: 4068 2858

Bruce Hwy, Tully

KOOL FM 98.3

Edith St., Innisfail •

Radio 4KZ 531 (See AD)

Edith St., Innisfail •

email: tourism@ccrc.qld.gov.au

RADIO STATIONS

OSEPHINE FALLS - THE GOLDEN HOLE

• Driving to Cairns from Innisfail on Bruce H'way, turn left at Palmerston H'way turnoff (4 km). Drive approx. 30 kms to Wooroonooran NP. Vantage points, Crawford's Lookout & Mamu Rainforest Canopy Walkway, give spectacular views of the Johnstone River Gorge. There are many picnic and swimming spots such as Henrietta & Goolagan's Creek & self-guided walks. Go back towards Innisfail, take South Johnstone turnoff on right and take a scenic drive along Henderson Drive to Wangan then Paronella Park. • Driving north to Cairns turn off & drive 8 km to Josephine Falls carpark. This is the starting point for Broken Nose & the Summit treks (see Walking Track maps over). Take picnic lunch, 10 min. walk through beautiful rainforest to Falls. • Returning, turn right to visit deep waterhole of The Golden Hole Recreational Area.

leyer Ave, Wangan

Mena Creek

Mena Creek Eco Gardens 7 Mena Creek Rd, Mena Ck

Mena Creek Hotel

Orchid Beach

Crystal Creek 65kms to Townsy

Eco Gardens

SPLAY GARDENS - ACCOMMODA

Ph: (07) 4065 3421 Fax: (07) 4065 3423

E: menacreek17@bigpond.com

Port Hinchinbrook Resort & Marina

Mena Creek Road, Mena Creek, Q, 4871



•On your way to or from Cairns, take turnoff at **Babinda** to the **Boulders** (see maps over). • Coconut-fringed Bramston Beach is just 13 km from the highway (turnoff just south of Miriwinni). Have lunch or swim. Returning (6 km), take turnoff to **Eubenangee Swamp N.P.** • Follow walking track to Lookout (remember insect repellent). After walk, continue south past historic **Garradunga Hotel**. Follow Old Bruce Hwy and signs around to left to Flying Fish Point/Innisfail (alternate route). Catch the feeding of the crocodiles and other wildlife at fabulous Johnstone River Crocodile Park. Continue to the Coconuts (turnoff to view the mouth of the river), panoramic Lookout, Flying Fish Point (Tourist Park), then to secluded Ella Bay N.P.

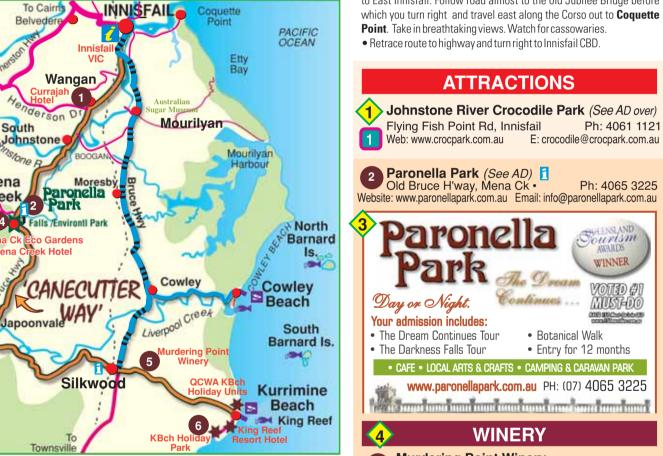


COQUETTE POINT - AUSTRALIAN SUGAR MUSEUI · ETTY BAY - MOURILYAN HARBOUR

From Innisfail, drive south on Bruce H'way (1 km) and turn right to Townsville. Continue until **Mourilyan** (8 km). Stop at the **Museum** and experience the drama and heritage of the Sugar industry.

- Take next left turn to **Etty Bay**, follow sign left (13 km). Look out for **cassowaries** as you drive over the top of the range but don't miss the breathtaking ocean view. Go for swims & enjoy lunch under large shady trees that line this charming beach.
- Driving back, take turn on left & go to Mourilyan Sugar Terminal (7 km) and Mourilyan Harbour and boat ramp. Don't forget insect repellent when fishing & crabbing.

• Visit the coral beaches of **Barnard Islands** (N.P. permits required) or Olive Rock for great fishing • Returning, follow h'way all the way to South Innisfail. Turn right at sign to East Innisfail. Follow road almost to the old Jubilee Bridge before



PARONELLA PARK - CANECUTTER WAY

From Innisfail, drive south on Bruce H'way (1 km) and at Townsville turn off, drive straight

ahead along the **Canecutter Way** (Old Bruce H'way).

South Johnstone (8 km), Mena Creek and Paronella Park (17 km), a must see destination needing to be seen to be believed (allow 2 hrs). Historic buildings, guided tours, rainforest walks, tropical gardens & picnic area.

• Drive on to **Silkwood**, home of Australia's smallest National Bank, and on to **Kurrimine Beach**, where **King Reef** is just 100 metres off shore.

Ph: 4066 2000

Ph: 4066 2000

Fax: 4066 4022

Ph: 4066 2000


Fax: 4066 4022

Fax: 4066 4022

access to a boat ramp. View or visit the uninhabited Barnard Islands. (National Park permits required). Take a picnic lunch and walk south along the beach to the mouth of iverpool Ck for a spot of fishing.

Murdering Point Winery 161 Murdering Pt Rd, Silkwood East Ph: 4065 232 Email: info@murderingpointwinery.com.au Fax: 4065 2247 POINT WINER 161 Murdering Point Rd SILKWOOD EAST QLD 4857 T: 07 4065 2327 F: 07 4065 2247 info@murderingpointwinery.com.au





HINCHINBROOK RESORTS

FERRY, CRUISE & BOAT CHARTERS

Total relaxation at this secluded award-winning eco-resort

Hinchinbrook Island Wilderness Lodge

Cape Richards (See AD)

Port Hinchinbrook (See AD)

website: www.porthinchinbrook.com.au

6 Hinchinbrook Resorts & Cruises


Day Cruise or Hinchinbrook Is Camper Transfers


Port Hinchinbk Marina (See AD)

website: www.hinchinbrookferries.com.au

website: www.hinchinbrookrésort.com.au

Port Hinchinbrook Resort & Marina






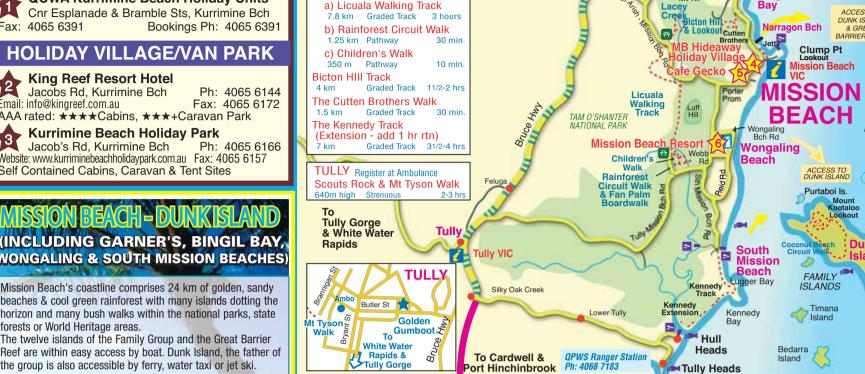




INNISFAIL AND MISSION BEACH









RESORTS

Mission Beach Resort (See AD) Wongaling Bch Rd, Mission Bch • Ph: 4088 8288 email: mbresort@bigpond.com · Toll free: 1800 079 024 web: www.missionbeachresort.com.au Fax: 4088 8299 Friendly, affordable in rainforest setting with 4 pools

HOLIDAY VILLAGE/VAN PARK

Mission Beach Hideaway Holiday Village Porter Prom, Mission Bch (See AD) Ph: 4068 7104

INNISFAIL

Flying Fish Point Tourist Park (See AD) Elizabeth St, Flying Fish Point, I'fail Ph: 4061 3131 Fax: 4061 8533 email: info@ffpvanpark.com.au Mango Tree Tourist Park

Adj. Bruce H'way • 6 Couche St, Innisfail • Ph: 4061 1656 Fax: 4061 4656 email: info@mangotreepark.com.au Shady drive thru sites, Campers Kitchen, free BBQ, Pool & E/s cabins on banks of Sth Johnstone R. RACQ ★★★☆ BIG 4 & Q PARK

RiverDrive Van Park (See AD) 7 River Ave, Bruce Hwy (Sth), Innisfail • Ph: 4061 2515 Shady walk to town, FREE BBQs, Right on River, ★★☆

HOTEL/MOTEL/APARTMENTS

Barrier Reef Motel (See AD)

Bruce Hwy South, Innisfail • Ph: 4061 4988 website: www.barrierreefmotel.com.au Fax: 4061 2896 Air conditioned units, restaurant & bar, RACQ ★★★☆



lission Beach Resort 3 Bars

MISSION BEACH EATERY

Cafe Gecko Sh6 Porter Prom, Mission Beach; Ph: 4068 7390

Ph: 4061 2515 Fax: 07 4061 7777

4068 7390

Email: riverdrv@bigpond.net.au

Fitzgerald Esp, Innisfail • Ph: (07) 4061 1579

281 Flying Fish Point Rd, Innisfail Ph: 4061 1121

WILDLIFE PARK / GARDENS

Johnstone River Crocodile Park (See AD)

Website: www.crocpark.com.au Email: crocodile@crocpark.com.au

Class Seafood

961 157/9

51 Fitzgerald Esp Innisfail

FISH & SEAFOOD

Innisfail Fish Depot

Homemade Pies Pastries and Cakes Great Home Cooking cnic Hampers & Celebration Cakes (available upon request)

If you're looking at buying, selling or renting a property in Innisfail, North Queensland, look to A&A Realty for all your Real Estate needs.

Mission Beach

Hideaway

Courtesy Tour Transfers • Pick up from Bus Terminal

• Tourists Only - No Permants • Playground & Rec Room

• Rain Forest Setting Opposite a Golden Beach

Villa En Suite Cabins • Tent Sites • Fishing Jetty/Ramps

• TV Cable Connections - 5 Channel Reception

phone: 07 4068 7104

A&A Realty

70 Edith St, İnnisfail

website: www.aarealty.net

70 Edith Street, Innisfail QLD 4860 Phone: (07) 4061 1466 arealty@aarealty.net internet: www.aarealty.ne

REAL ESTATE AGENT

(See AD)

Ph: 4061 1466

Fax: 4061 4967

INNISFAIL EATERY

Roscoe's Piazza

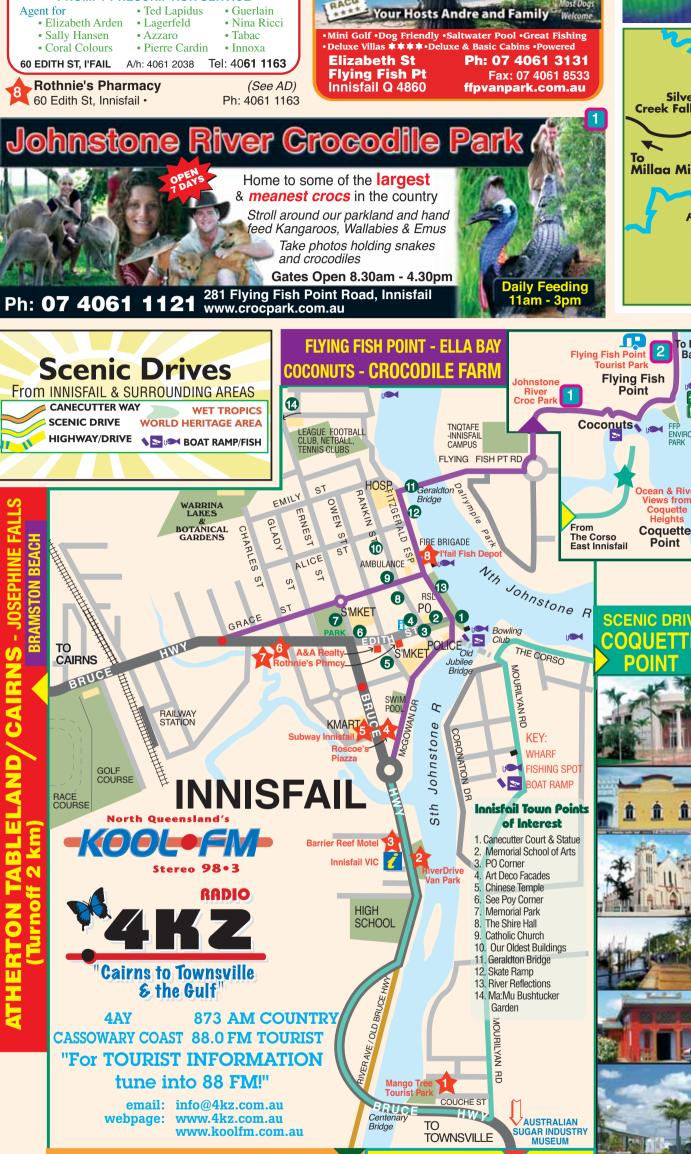
3B Ernest St (Bruce Hwy), I'fail; Ph: 4061 6888 Seafood-Italian-Cappuccino, Lunch/Dinner 7 Days



Seafood wholesalers & retailers-fish, crabs, bugs, prawns Subway Innisfail Sh1, 1 Clare St, Innisfail;

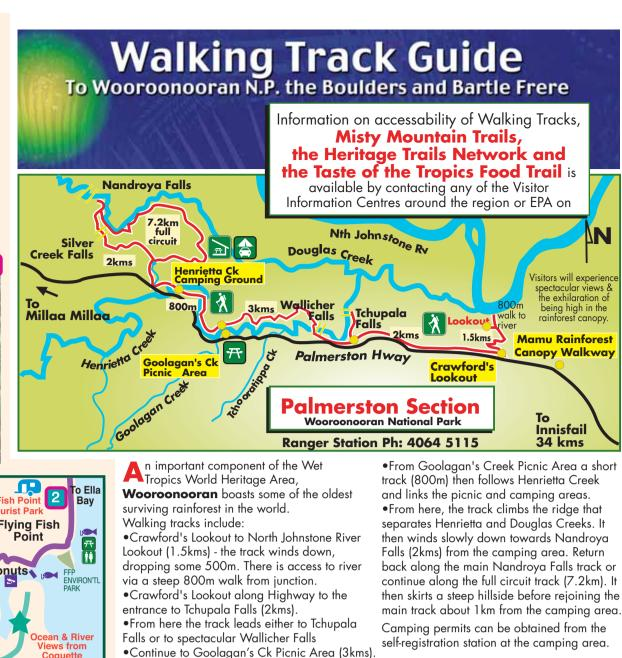
Eat Fresh, Open 7 Days

Ph: 4061 9838



George Kotzas, Ph.C., M.P.S.

YOUR FAMILY CHEMIS



The 'Boulders'

FOR YOUR SAFETY Babinda Creek has claimed many lives. KEEP TO WALKING TRACKS. Only 8 kilometres

from the Babinda turnoff beneath the foothills of Bartle Frere, lie the beautiful Boulders which is the starting point for several

xcellent bushwalks. These include: Devil's Pool Walk to the Boulders Lookout (100m); Devil's Pool Lookout (470m) and onto

Boulders Gorge Lookout (600m)



EXTREME DANGER

At 1622 metres, Bartle Frere is Queensland's The trail to Broken Nose is 10km return (allow Keep to marked trail as it is easy to get lost in A camping permit is required & available from a of Miriwinni) on the Bruce Highway. The park one day so the hike is best undertaken over 2 days. From the parking area you will make a steep Before departing for this hike please ensure you:gradual climb coming to Big Rock Camp. You seek local info from Ranger Station; Be sure to make private transport arrangements. - take a fuel stove, no fires permitted.

8hrs), is difficult and steep. There is no water along the trail. Offers excellent views of the coast and the Atherton Tableland

self-registration stand at Josephine Falls trail end. Only the fittest bushwalkers can cover this distance in SAFETÝ FOR HIKERS

wet & cold conditions; - give details of proposed trip to a responsible



highest peak. Distance to the Summit is 7.5 kilometres (allow 2 days return). The trail is unformed and very steep in some places. dense rainforest. Access to the trail is at the turnoff to Josephine Falls (2 kilometres south entrance is 8 kilometres from the turnoff. can either climb to Broken Nose or continue, to pass over numerous granite boulders, and on to the Summit. From the Summit, you can return to your starting point or continue on to the Junction camp (15 kilometres total length).

 have correct maps and compass; - have adequate food, water, clothing suitable for